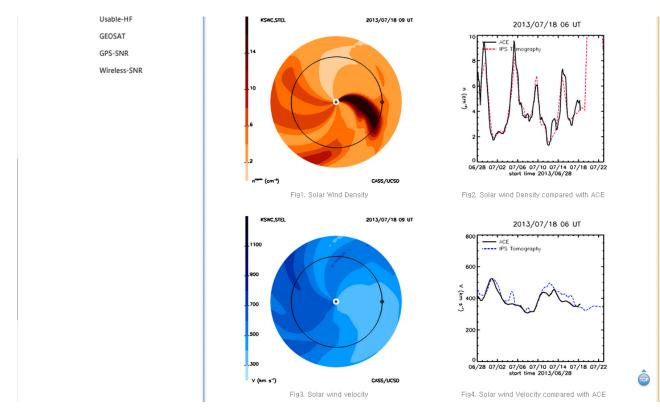
Planetary and Solar Radio Occultation/Scintillations

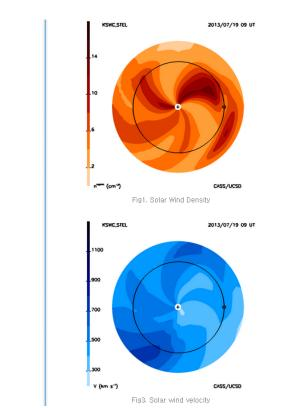
KSWC-UCSD_Forecast_Overview_Screenshot_180718_06-09UT



KSWC-UCSD_Forecast_Overview_Screenshot_180719_06-09UT

Usable-HF

GEOSAT GPS-SNR Wireless-SNR



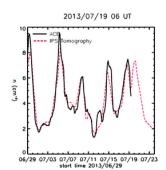
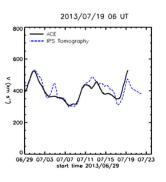
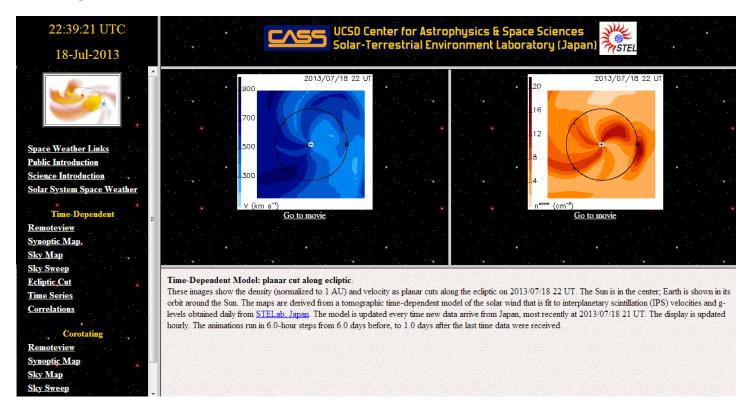


Fig2. Solar wind Density compared with ACE

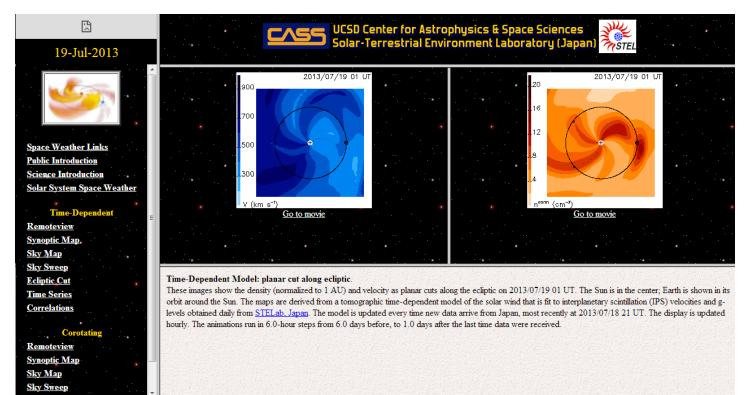


TOP

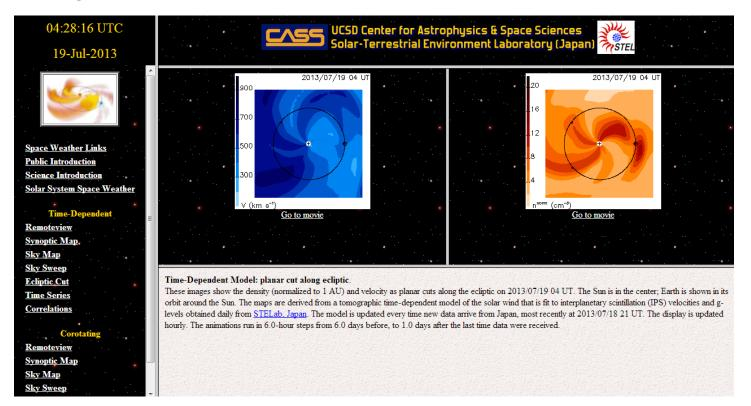
UCSD_Ecliptic_Forecast_Screenshot_180718_22UT



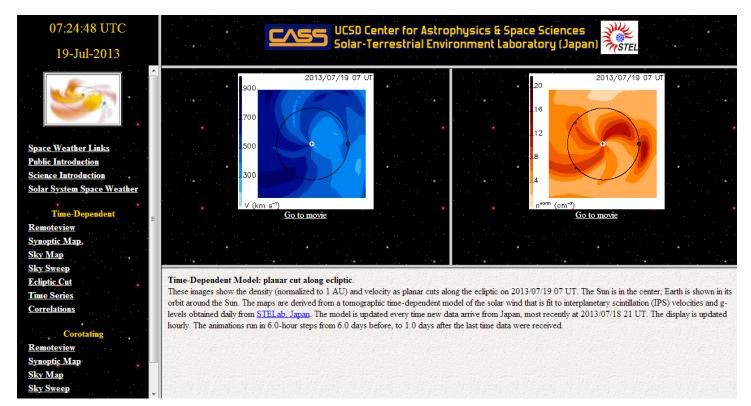
UCSD_Ecliptic_Forecast_Screenshot_180719_01UT



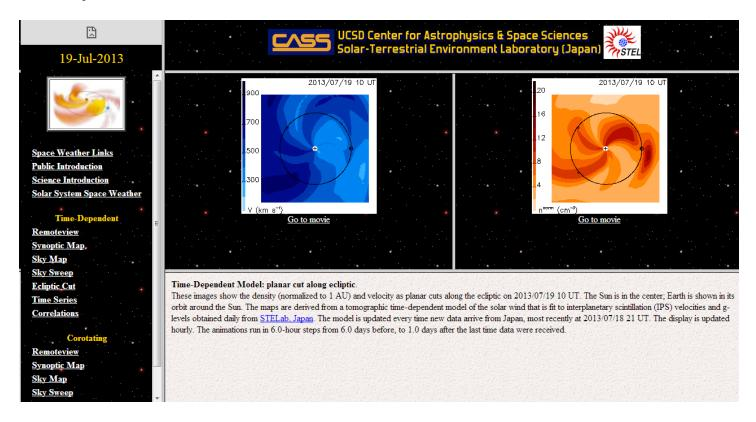
UCSD_Ecliptic_Forecast_Screenshot_180719_04UT



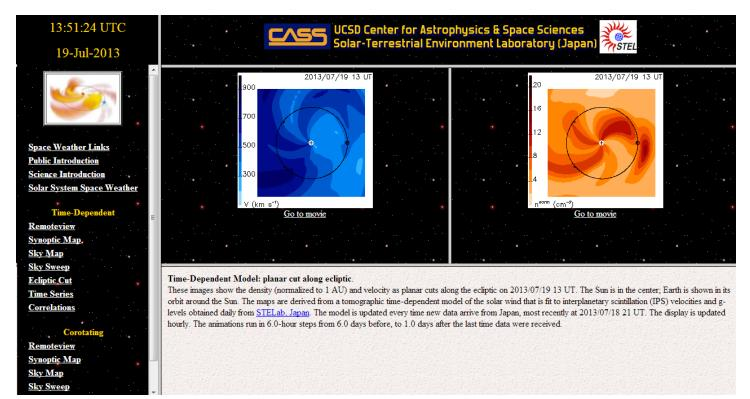
UCSD_Ecliptic_Forecast_Screenshot_180719_07UT



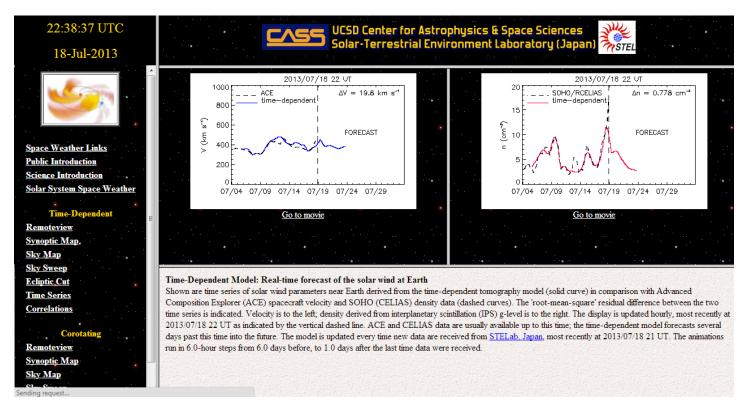
UCSD_Ecliptic_Forecast_Screenshot_180719_10UT



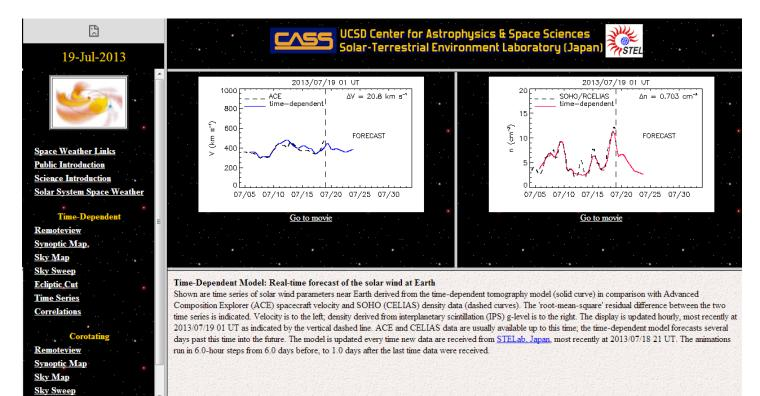
UCSD_Ecliptic_Forecast_Screenshot_180719_13UT



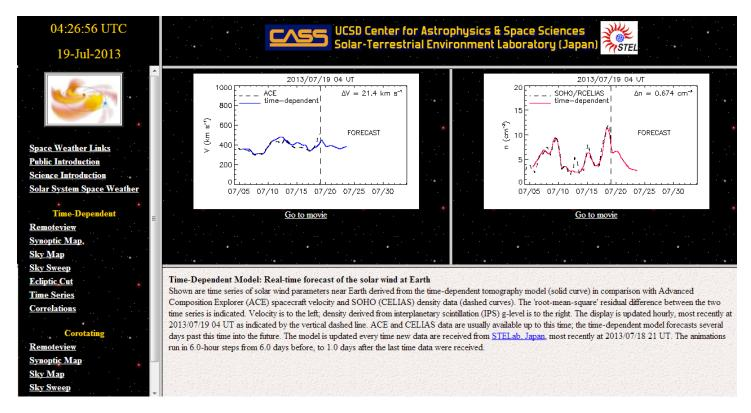
UCSD Timeseries Forecast Screenshot 180718 22UT



UCSD_Timeseries_Forecast_Screenshot_180719_01UT

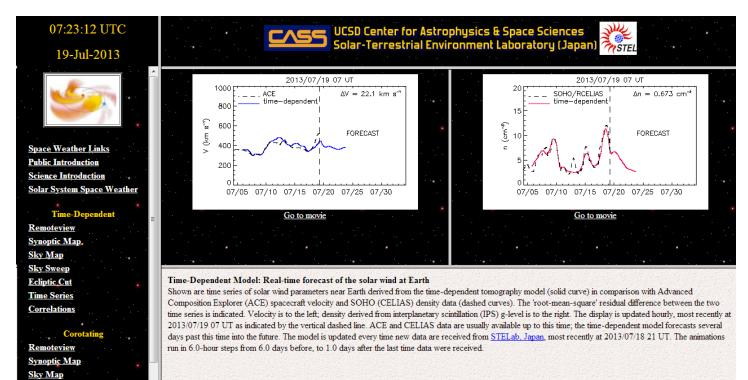


UCSD_Timeseries_Forecast_Screenshot_180719_04UT

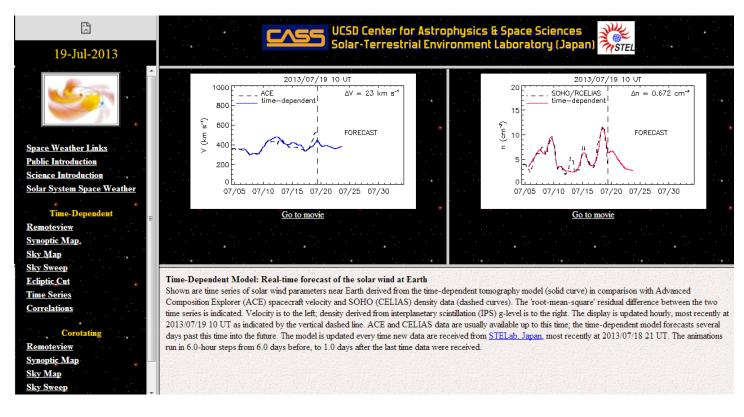


UCSD_Timeseries_Forecast_Screenshot_180719_07UT

Sky Sweep



UCSD_Timeseries_Forecast_Screenshot_180719_10UT



UCSD_Timeseries_Forecast_Screenshot_180719_13UT

